2025

Transportation Priority Projects

Draft May 15, 2025





Table of Contents

Table of Contents	. i
Priority Road Projects	1
Freight Projects	.2
TRIP/CIGP Projects	2
Transit Projects	2
Surface Transportation Program Projects	3
Multi-Use Trail Projects	4
Lakeland Area Alternative Analysis Projects	.4
Map of 2025 TPO Priority Projects	5
Map of State Road 60 Projects	6
Polk TPO – Sarasota/Manatee MPO TRIP List	7
Map of Thompson Nursery Road TRIP/CIGP Project	8

DRAFT i MAY 15, 2025



				Project	Status		2025 Priority	Fiscal Year	Funding	Project
Priority	Project	Project Description		Design	ROW	CST	Request Phase(s)	Requested	Source Requested	Cost (\$1,000)
Candio	date Priority Ro	oad Projects (Non-SIS Roads) - State Funds and other Surface Transportat	ion Progra	ım (STP) Fı	unds					
1	US 98 Widening, TSM & Operational Improvements FPN: 197564-4	This portion of US 98 is one the most congested state highways in Lakeland and is a long-standing priority of the TPO to widen the corridor from 4 to 6-lanes from Edgewood Dr to Sylvester Rd. Project is broken down into three segments. Portions of the corridor are operating over capacity.	Complete	Complete	Complete	Unfunded	Construction	FY 2026/27 - 2030/31	STP/other State funds	\$38,814
2	US 17/92 FPN: 431351-1	Long-standing priority of the TPO to widen a small section of US 17/92 in Downtown Haines City between 1st St. and 17th St. Volume approaching capacity of the roadway.	Ongoing	Unfunded	Unfunded	Unfunded	Design	FY 2026/27 - 2030/31	STP/other State funds	\$5,000
3			Ongoing	Unfunded	Unfunded	Unfunded	Design	FY 2026/27 - 2030/31	STP/other State funds	\$22,500
4	·		Complete	Unfunded	NA	Unfunded	Design/CST	FY 2026/27 - 2030/31	STP/other State funds	\$27,071
5	US 17/92 Polk County will be widening CR 557 from US 17/92 to Interstate 4. This project will evaluate the needed Intersection Improvement at US 17/92 and CR 557 in Downtown Lake Alfred.		Ongoing	Unfunded	Unfunded	Unfunded	Design	FY 2026/27 - 2030/31	STP/other State funds	\$5,000
6	US 17/92 Lake Alfred (442404-	Project will evaluate complete street improvements as recommended in FDOT US 17/92 Study (2019) through Downtown Lake Alfred.	Ongoing	Unfunded	Unfunded	Unfunded	Design	FY 2026/27 - 2030/31	STP/other State funds	\$5,000
7	Wabash Avenue Extension	Construction of a new 2-lane road between Harden Blvd and Ariana St. intended to provide additional north-south capacity in southwest Lakeland. The City of Lakeland is seeking Federal funding for construction of this new roadway.	Complete	Complete	Committed	Unfunded	Construction, CEI & Post- Des. Services	FY 2026/27 - 2030/31	Federal Funds	\$35,058
8	US 17	The US 17 Vision Plan Improvements consist of Complete Street project on US 17 from SR 540 (Cypress Gardens Blvd) to SR 544 (Havendale Blvd) - a distance of 2.8 miles. The goal of the project is to improve safety, improve the multimodal framework, intersection improvements, building place making features (gateway, way finding), and other improvements for the environment and comfort of the corridor users.	Unfunded	Unfunded	Unfunded	Unfunded	Design/ Construction	FY 2026/27 - 2030/31	STP/other State funds	\$881 PE \$7,340 CST
9	Cypress Gardens Blvd Corridor (West)	The City is requesting funding for the design and implementation of the recommendations from FDOT's Corridor Study for the portion of State Road 540 (Cypress Gardens Blvd) between 1st Street and CR 550 (Overlook Drive). Volume is approaching the capacity of the roadway.	Unfunded	Unfunded	Unfunded	Unfunded	Design/ Construction	FY 2026/27 - 2030/31	STP/other State funds	\$5,000
10	Cypress Gardens Blvd Corridor (East)	Complete Street project on SR 540/Cypress Gardens Boulevard from East Lake Summit Drive to Waterview Way extending approximately 1.75 miles. The project includes adding sidewalk connections, changing the typical section of the roadway, reconstructing the intersection at SR 540/Cypress Gardens Boulevard and Legoland Way.	Unfunded	Unfunded	Unfunded	Unfunded	Design/ Construction	FY 2026/27 - 2030/31	STP/other State funds	\$1,553 PE \$12,942 CST
11	Main Street Roundabout	The City of Bartow is requesting funding for the design and construction of a roundabout at the intersection of Main Street and North Second Avenue.	Unfunded	Unfunded	Unfunded	Unfunded	Design/ Construction	FY 2026/27 - 2030/31	Federal Funds Total	\$181 PE \$952 CST \$167,292

DRAFT 1 MAY 15, 2025



				Project	Status		2025 Priority	Fiscal Year	Funding	Project
Priority	Project	Project Description		Design	ROW	CST	Request Phase(s)	Requested	Source Requested	Cost (\$1,000)
Candi	date Freight Pr	ojects for Strategic Intermodal System (SIS) Funds								
1	State Road 60 widening FPN: 433856-2/3	State Road 60 is planned to be widened from two to four-lanes in eastern Polk County from CR 630 to just east of the Kissimmee River. State Road 60 is a regionally significant SIS freight corridor in Central Florida serving the seaports of Port of Tampa and Port Canaveral on either coast and one of Florida's largest inland ports in the Central Florida Integrated Logistics Center (ILC) in Winter Haven. The two-lane portion of State Road 60 in eastern Polk and western Osceola County between CR 630 and Florida's Turnpike is the only portion of the road that is not four or more lanes in Florida. The two-lane section of roadway, with little or no shoulders, presents an increased safety hazard for high-speed truck and automobile travel. This portion of State Road 60 has a high number of severe crashes and fatalities which result in very long road closures and delays.	Complete	Partially Funded	Unfunded	Unfunded	Design/ROW	FY 2029/30 - 2030/31	SIS/State Funds/NHFP Funds & TMA SU Funds (\$2M to match NHFP Grant)	\$19,600
		INCIDES.			"	l .			Total	\$19,600
Priority	Project	Project Description	PD&E		Status	CST	2025 Priority Request	Fiscal Year Requested	rear Funding P Sted Requested (\$	Project Cost
					Phase(s)	nequesteu	Requested	(\$1,000)		
		ation Regional Incentive Program (TRIP) and County Incentive Grant Program (Thompson Nursery Road is planned to be widened from two to four-lanes between West			Funded	Funded	Construction	FY 2026/27	Chaha	\$5,000
1	Thompson Nursery Road Widening	Lake Ruby Drive and US 27 in South Winter Haven. This segment of Thompson Nursery Road serves as Phase 2 of the larger improvement to extend and realign Thompson Nursery Road between US 17 and US 27. Upon completion, the expanded corridor will, along with State Road 540 (Winter Lake Road), provide a new contiguous four-lane connection between State Road 570 (Polk Parkway) and US 27.	Comepiete	Onderway	runded	runded	Construction	- 2030/31	TRIP/CIGP Funds	\$5,000
	ı								Total	\$5,000
			Project Status			I	2025 Priority	Fiscal Year	Funding	Project
Priority	Project	Project Description	PD&E	Design	ROW	CST	Request Phase(s)	Requested	Source Requested	Cost (\$1,000)
Candid	date Transit Pr	ojects - FTA and TMA-SU Funds								
1	Lakeland Intermodal Center	The Lakeland Intermodal Center will be a state-of-the-art transit terminal for the Citrus Connection, with a new transportation center for Citrus Connection staff, a parking garage supporting potential future SunRail commuter rail service, a re-located AMTRAK Station, as well as, planned re-development activity around the RP Funding Center convention center and arena complex.	Underway	Unfunded	Unfunded	Unfunded	Design	FY 2026/27 - 2030/31	FTA Funds	\$5,000
					•				Total	\$5,000

DRAFT 2 MAY 15, 2025



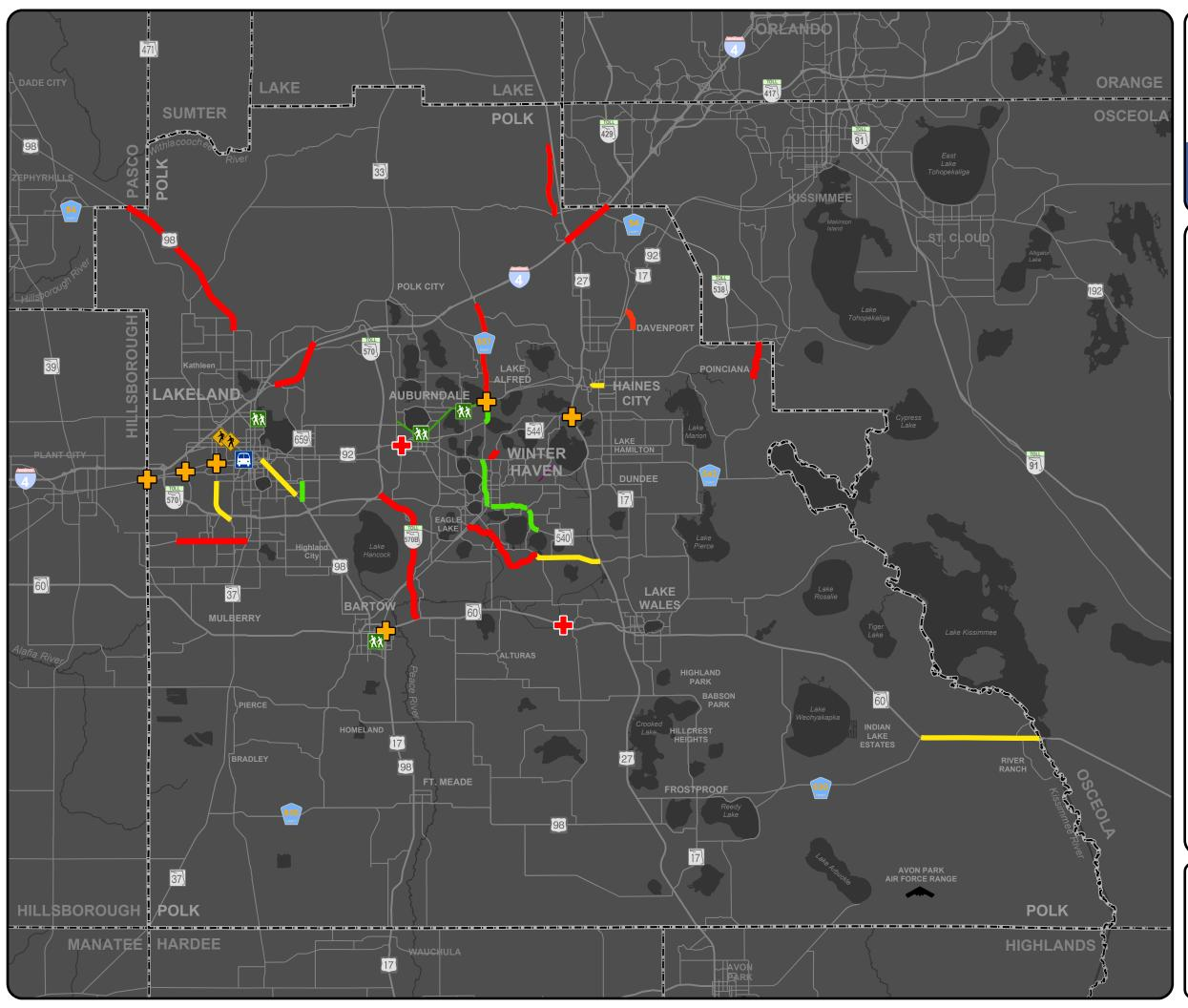
		Project Description		Project	Status		2025 Priority	Fiscal Year	Funding Source Requested	Project Cost (\$1,000)
Priority	Project			Design	ROW	CST	Request Phase(s)	Requested		
Candio	date Surface Tr	ansportation Program Projects - Lakeland & Winter Haven TMA SU & Tra	nsportati	on Alterna	tive Funds	(TAP) - Co	mplete Stree	ets & Multi	-Use Trails	
	Ave L NW Complete Street Enhancements	This project was a priority of the TPO in 2023, was funded by FDOT, then deleted from the Work Program due to the removal of Carbon Reduction funding from the Work Program. As a result, the TPO is establishing this project as its number one priority in this category for 2025. Project requests funding for complete street improvements including sidewalks, crosswalks, a roundabout and bike sharrows in Winter Haven.	Not Applicable	Committed	Not Applicable	Unfunded	Construction	FY 2029/30	TMA SU (4125302)/ TAP Funds	\$1,115
	Tenoroc Conenctor Trail	Project will complete a gap in the SunTrail network (Fort Fraser Trail Extension & Tenoroc Trail) and extends from East Robson Street in Lake Parker Park to Lake Crago Drive at Lakeland Regional Cancer Center This project is, also, part of Lakeland's Lake-to-Lake Bikeway Network and is, ultimately, part of the SunTrail Network which includes the Collier County to Polk Regional County Corridor.	Not Applicable	Committed	Not Applicable	Unfunded	Construction	FY 2026/27 - 2029/30	TMA SU (4125302)/ TAP Funds/SUN Trail Funds	\$3,268
	Sidewalk	The Fairbanks Street Sidewalk project will add a sidewalk along the south side of Fairbanks Street between W. Bella Vista Street and FL-539/Kathleen Road addressing the bicycle/pedestrian needs and will support the redevelopment goals of this area and fill a gap in the connectivity of sidewalks and pedestrian network.	Not Applicable	Committed	Not Applicable	Unfunded	Construction	FY 2025/26 - 2029/30	TMA SU (4125302)/ TAP Funds	\$500
	Corridor Safety Project	This project is on the Collier to Polk Regional SunTrail Corridor and will fill sidewalk gaps, provide intersection traffic calming for speed management, crosswalk improvements, introduce signage and pavement markings for non-motorized roadway users, and add shared-use path elements where feasible. The extent of the project will be 2.02 miles on Jackson Avenue from East Clower Street/Shumate Drive to the Fort Frasier Trail with a width of 10 feet to 12 feet of concrete surface.	Not Applicable	Unfunded	Unfunded	Unfunded	Design/ Construction	FY 2026/27 - 2029/30	TMA SU (4125302)/ TAP Funds/SUN Trail Funds	\$752 PE \$3,363 CST
	Blvd) Bridge Improvements (Bridge	This project consists of a request for PD&E and preliminary design phase (up to 30%) for appropriate bicycle/pedestrian infrastructure on, or adjacent to, the US 92/Memorial Boulevard that spans the CSX "S" Line and State Road 539 (Kathleen Road), just northwest of downtown Lakeland. This project is in response to the recommendation from FDOT's AAA Study (2019).	Not Applicable	Unfunded	Unfunded	Unfunded	PD&E/Design (30%)	FY 2026/27 - 2029/30	TMA SU (4125302)/ TAP Funds	\$2,000

DRAFT 3 MAY 15, 2025



		Project Description		Project	Status		2025 Priority	Fiscal Year	Funding Source Requested	Project	
Priority	Project			Design	ROW	CST	Request Phase(s)	Requested		Cost (\$1,000)	
Candidate Regional Multi-Use Trail Projects - Transportation Alternative Funds (TAP), SUNTrail and Lakeland/Winter Haven TMA SU Funds											
1	Old Dixie Trail - Auburndale to Haines City FPN: 435391-2	Regional multi-use trail between Auburndale and Haines City. Joint application prepared by Auburndale, Lake Alfred, Winter Haven and Polk County. Trail will link the Auburdale/Van Fleet Trail with the Lake Alfred/Chain of Lakes Trail. Part of Florida's SUN Trail network.	Complete	Underway	Unfunded	Unfunded	ROW, Construction	FY 2026/27 - 2030/31	Florida SUN Trail Funds	\$14,750	
2	Lake Parker - Tenoroc Conenctor Trail (Lakeland)	Project will complete a gap in the SunTrail network (Fort Fraser Trail Extension & Tenoroc Trail) and extends from East Robson Street in Lake Parker Park to Lake Crago Drive at Lakeland Regional Cancer Center This project is, also, part of Lakeland's Lake-to-Lake Bikeway Network and is, ultimately, part of the SunTrail Network which includes the Collier County to Polk Regional County Corridor.	Not Applicable	Committed	Not Applicable	Unfunded	Construction	FY 2026/27 - 2030/31	SUN Trail/TMA SU (4125302)/ TAP Funds	\$3,268	
3	Jackson Avenue Corridor Safety Project (Bartow)	provide intersection traffic calming for speed management, crosswalk improvements,	Not Applicable	Unfunded	Not Applicable	Unfunded	Construction	FY 2026/27 - 2030/31	SUN Trail/TMA SU (4125302)/ TAP Funds	\$3,534	
									Total	\$21,552	
Priority	Project	Project Description		Project Status Design ROW CST		CST	2025 Priority Request Phase(s)	Fiscal Year Requested	Source	Project Cost (\$1,000)	
Candi	date Projects f	rom Lakeland Area Alternative Analysis (AAA) - State Funds, Surface Tra	nsportatio	n Program	Funds, or	TMA-SU F	unds				
1	SR 539 (Kathleen Rd)	Pedestrian/complete street and intersection improvements between 8th and 14th Streets.	Unfunded	Unfunded	Unfunded	Unfunded	Design/CST	FY 2025/26 - 2029/30	SF/STP/TMA SU funds	\$1,000	
2	Lake Beulah- Bonnet Springs Park	With the opening of Bonnet Springs Park immediately north of SR 548/George Jenkins Boulevard, a bicycle/pedestrian route has become an even more important connection to Downtown and will complement the roundabout recently completed at the adjacent	FDOT's Polk Rail Study	Unfunded	Unfunded	Unfunded	Funding for Design & ROW	FY 2025/26 - 2029/30	Other State/ Federal Rail - Intermodal Funds	\$2,000	
	Bicycle/Pedestri an Tunnel - Sloan Avenue	"Five Points" intersection.							Tullus		

DRAFT 4 MAY 15, 2025





2025 Transportation Priority Projects

Legend

Funded Highway Projects FY 2025 - 2030

- Committed/Funded Highway
 Projects
- Committed/Funded Intersection/
 Interchange/Bridge Project

Candidate Highway Projects FY 2025/26 - 2030/31

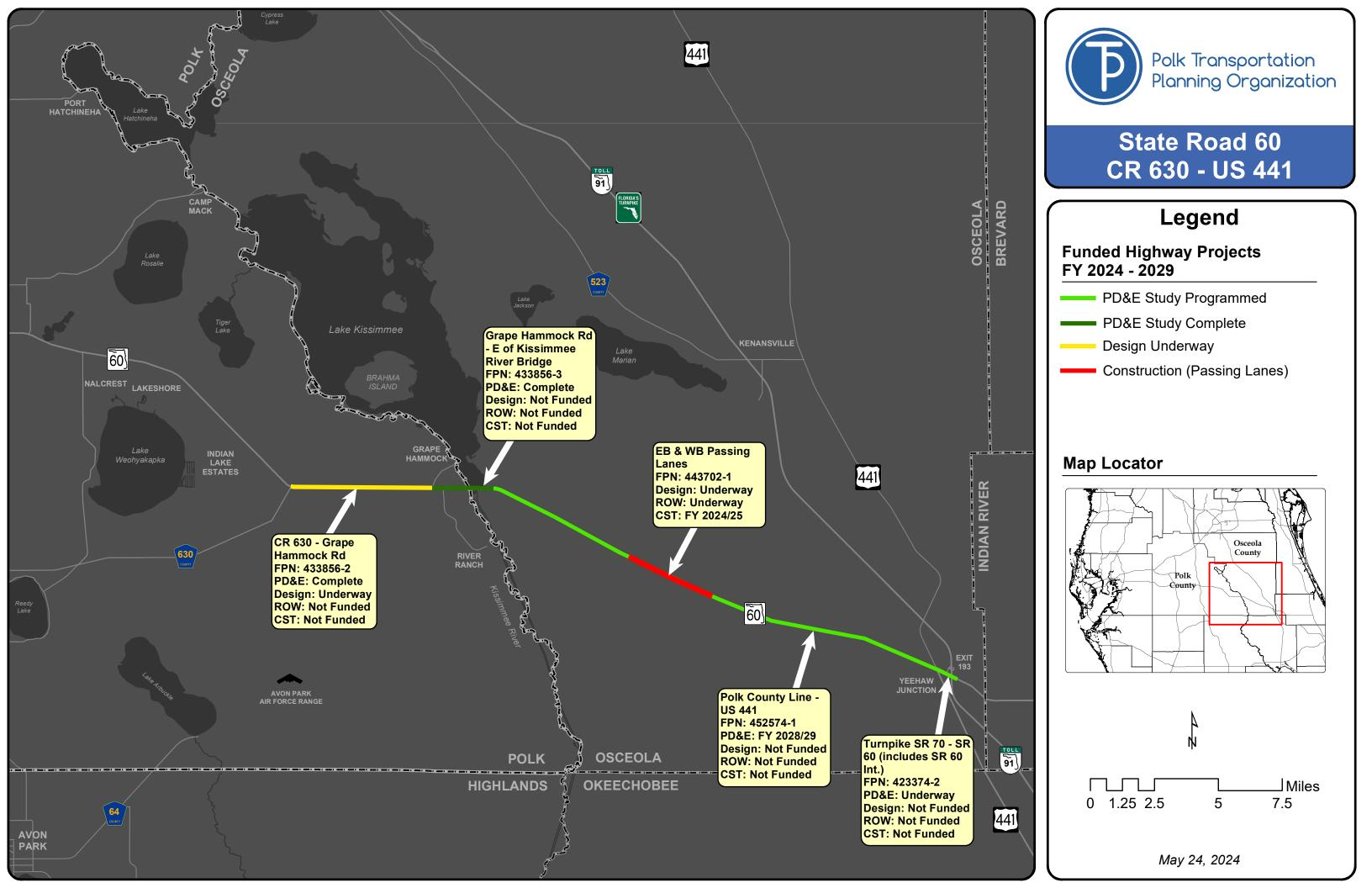
- New Road/Road Widening
 Project
- Intersection/Interchange Project

Other Candidate Projects FY 2025/26 - 2030/31

- Complete Street/Congestion
 Management
- Bicycle/Pedestrian
- –<mark>₩</mark>– Multi-Use Trail

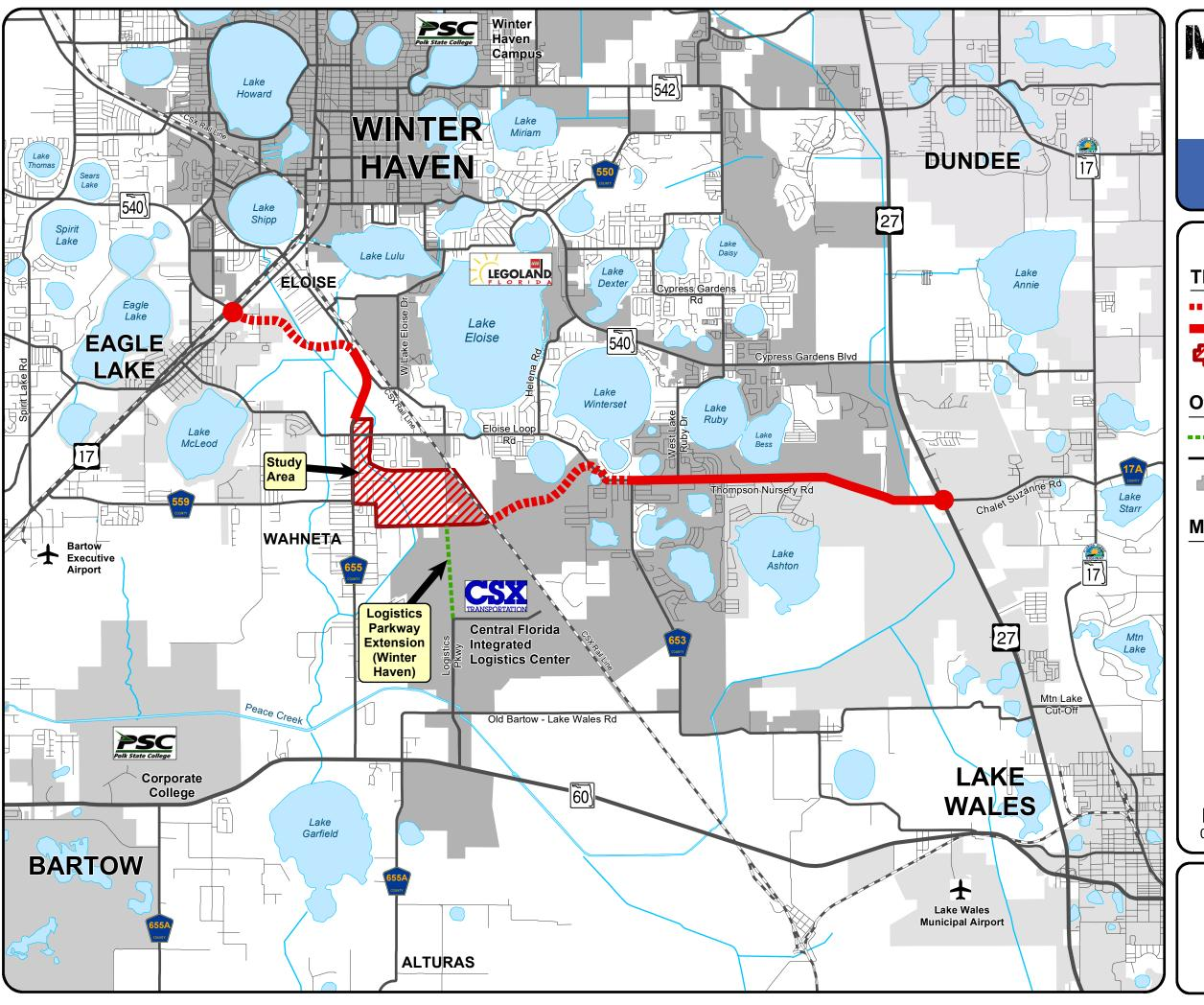


DRAFT May 15, 2025



SCTPA District 1 MPOs - DRAFT 2025 TRIP Project List

2025 Rank	FPN#	Project Name	Description	Agency	Requested Phase(s)	TRIP Funding Request	Total Project Cost
1		THOMPSON NURSERY RD FROM WEST LAKE RUBY DRIVE TO US 27	Widen from 2 Lanes to 4 Lanes	Polk County TPO	ROW	\$ 5,000,000	\$22,000,000
		FRUITVILLE RD FROM SARASOTA					
2		CENTER BLVD TO LORRAINE RD	Widen from 2 Lanes to 4 Lanes	Sarasota/Manatee MPO	CST	\$ 12,533,934	\$25,067,869
		LORRAINE RD FROM PALMER BLVD	Construct two outer lanes				
3		TO FRUITVILLE RD	of new four lane roadway	Sarasota/Manatee MPO	CST	\$ 25,072,461	\$50,144,922
4		LORRAINE RD FROM SR 72/CLARK RD TO KNIGHTS TRAIL - SEGMENT B	Construct new four lane roadway	Sarasota/Manatee MPO	CST	\$ 24,569,060	\$49,138,119
_		LORRAINE RD FROM SR 72/CLARK RD					4
5		TO KNIGHTS TRAIL - SEGMENT C	Construct new four lane roadway	Sarasota/Manatee MPO	CST	\$ 33,587,042	\$67,174,084
			Intersection improvements at				
6		SR 72/CLARK RD AT MCINTOSH RD	Clark Rd (SR 72) and McIntosh Rd	Sarasota/Manatee MPO	PE	\$ 1,000,000	\$2,000,000
		*FORT HAMER RD FROM RIVE ISLE RUN TO US 301	Project is not listed in current MPO LRTP	Sarasota/Manatee MPO		\$ 9,682,150	
		CR 557 FROM NORTH OF US 17/92		D. H. G TDG		4 5 000 000	
		TO INTERSTATE 4		Polk County TPO		\$ 5,000,000	
		NORTH RIDGE TRAIL FROM DEEN STILL RD					
		-TO SAND MINE RD		Polk County TPO		\$ 5,000,000	
		HONORE AVE FROM FRUITVILLE RD TO 17TH ST		Sarasota/Manatee MPO		\$ 5,010,000	





Thompson Nursery Rd US 17 - US 27

Legend

Thompson Nursery Rd Projects

New 4-Lane Road



2 to 4-Lane Road Widening New 4-Lane Road - Corridor being Studied

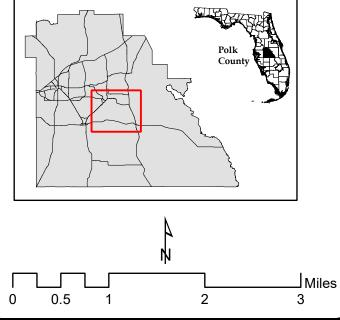
Other Map Features

•••• Other Road Projects

Other Major Roads

City Limits (color varies)

Map Locator





May 15, 2025